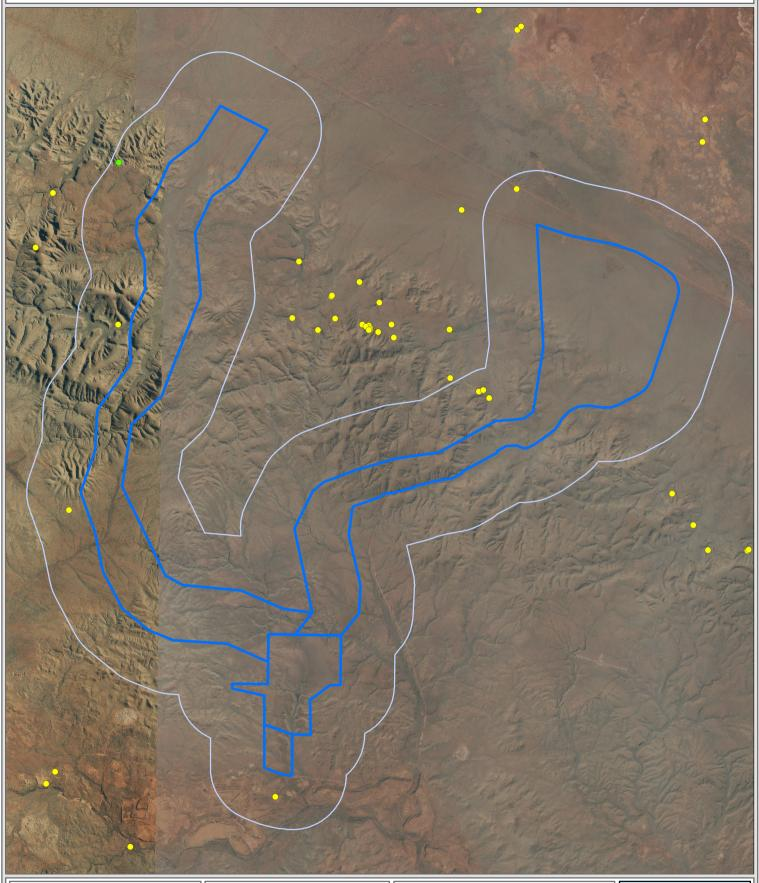
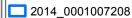
Map Version: 1.10 Date: 11/12/2014 OEPA GIS Section





2km Buffer



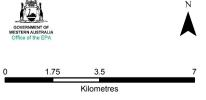
DPaW Declared Rare & Priority Flora (2013)

Rare

SOURCE DATA Landgate: Roads (2013), Cadastre (2013) Aerial: Virtual Mosaic EPSG:28350 (Aug 2013)

File No: 2014_0001007208, AC01-2014-0182 Location Path: I:\Projects\epasu\minor_projects\eia\20141210_2014_0001007208_AAMC Extension Mining Project

SIM Ref. Pt. (Decimal Degrees): 119.0701, -22.5986



Projection: Map Grid of Australia Zone 50 Datum: Geocentric Datum of Australia, 1994 Scale: 1:140,000 at A4

